# Glaciers on Mars: looking for the ice

One of the scientists' main interests in Mars research is water. Is there water on Mars?

#### By Miguel A. de Pablo and Juan D. Centeno

t the expected time, the orbiter, flying at about 300 km in altitude and around 3.5 km.s<sup>-1</sup>, focused toward the surface of the arid, cold and reddish planet and opened the shutter of the complex and precise camera. A new image from the Martian surface, and gigabytes of data, were then recorded at the same time. This process has been repeated many times in recent decades by the different orbiters, landers and rovers<sup>w1</sup> that we have sent to our nearest planet. Every new image and data set increases the incredibly huge database<sup>w2,w3</sup> of information on Mars. Scientists from all around the world use these resources to study the planet's chemical, physical, climatic and geological environment, with the aim of understanding more about Mars and how it – and even Earth – has evolved. This widespread availability of images<sup>w4</sup> and data is one of the most amazing phenomena in the history of science

Do you know the composition of the Martian polar caps?

The northern polar cap of Mars is mainly  $H_2O$  ice. However, the southern polar cap comprises  $H_2O$ ice and  $CO_2$  ice.

– never before have so many experts shared so much information and produced so many models and results.

#### Water and ice on Mars

<u>BACKGROUN</u>

One of the scientists' main interests in Mars research is water. Is there water on Mars? Where is it? Is it liquid or frozen? In the past, were there oceans, seas, lakes and rivers on Mars? How did they disappear? Is their disappearance related to the past and present climate of the planet? But also: Is there, or was there, life on Mars? And could humans live there one day?

Thanks to the data acquired by orbiters, landers and rovers<sup>w5</sup>, we know True-colour image of Mars. The image was acquired in 2007 from a distance of about 240 000 km; its resolution is about 5 km/pixel.

that Mars had liquid water millions of years ago – flowing on its surface, filling the basins of impact craters, forming lakes, flowing downslope of some volcanoes' flanks, from the Martian highlands to the lowlands, where an extensive ocean could have existed (referred to as Oceanus Borealis).

Solid water is a different matter. Ice polar caps on Mars were identified from telescopes and clearly recognisable on orbiters' images<sup>w6</sup>, and frozen soils have been confirmed in several places on the planet, mostly thanks to



## **Cutting edge science**

Image courtesy of NASA/JPL/HiRISE/University of Arizona

PhysicsAges 10-11+

The article is interesting because the teachers and students can understand that currently research can be done if you spend many hours in search of free international databases, if you compare many images and of course if you have expertise in a scientific field. Then you can emit a theory which has to be proved by another research and so on. The supplementary links and educational resources can be the starting point for inquiry based learning projects with the title like these: Earth and Mars Similarities, Studying the Mars Planet or Life on Mars. Corina Lavinia Toma, Computer Science High School "Tiberiu Popoviciu"

Cluj Napoca, Romania

the images reported by NASA's *Phoenix* mission at high latitudes. The low temperatures of the planet throughout the year, measured by different landers and rovers (such as *Viking I and II, Mars Pathfinder, Spirit, Opportunity* and *Curiosity*, which arrived on Mars in August 2012), confirm that ice is stable at all latitudes. In fact, the

mean temperature of Mars is about -80 °C during daytime; at the Equator, the sunny slopes in the summer at noon hours can reach a surface temperature of 15 °C.

#### **Studying martian glaciers**

Today, research on Martian ice<sup>w7</sup> focuses on finding evidence of the pres-

Image courtesy of NAS/JPL/HiRISE/University of Arizona

HiRISE image of Mars from NASA's Mars Reconnaissance Orbiter mission, showing the surface with very high resolution (0.35 m/pixel), enough to identify features as small as 1 m in size.

ence of ice and glacial-related features using new high-resolution (as high as 35 cm/pixel) images acquired by the active missions of NASA and the European Space Agency (ESA). Our research group focused on the northwest flank of the Hecates Tholus volcano in the Elysium region of Mars, at tropical latitudes of the northern hemisphere. We analysed all the available images from different orbiters covering this region (at different spectral, temporal and spatial resolutions), and observed features that we interpreted to be caused by glacial erosion or sedimentation: moraines, crevasses, roches moutonnées, glacial cirques, hanging valleys, eskers, drumlins or arêtes, among others<sup>w9</sup>.

Our interpretations were based on the comparison between the *marsforms* (the reliefs observed on Mars)



This unusual structure with traces of a glacier is located in Promethei Terra at the eastern rim of the Hellas Basin. A so-called 'block' glacier flowed from a flank of the massif, past mountains several thousand metres high, into a bowl-shaped impact crater, nine kilometres wide, which has been filled nearly to the rim. The block glacier then flowed into a 17 kilometre wide crater, 500 metres below, taking advantage of downward slope.

Images courtesy of NASA/JPL/University of Arizona



Polygonal terrain, typical of frozen soil areas on Earth, surrounding the *Phoenix* landing site.

and the terrestrial landforms in the Alps, Iceland or Antarctica, where we conducted fieldwork looking for terrestrial analogues. We also used the 'multiple working hypotheses' scientific method to discard other processes that are able to produce similar features as the origin of the *marsforms* we observe. Then, after months of



# Did you know that Martian volcanoes had glaciers?

Many Martian volcanoes show reliefs on their flanks that are caused by glacial ice flows – just as we see on Earth. Those volcanoes are located not at polar but at tropical latitudes. Olympus Mons, Ascraeus Mons and Hecates Tholus are examples of volcanoes with glaciers, similar to Mount Kilimanjaro (Tanzania) and Cotopaxi (Ecuador) on Earth. Polygonal terrain near the northern polar cap of Mars, where water ice was observed just a few centimeters below the surface.




work in front of the computer<sup>w8</sup> and on different field trips, and thanks to the satellite images and topographic, spectrometric and thermal data, we carried out a detailed description, mapping and age determination of the features observed on the flank of the Martian volcano. Our first conclusion, based on the long list of glacial-related features on the Hecates Tholus volcano, is that an important amount of ice existed there for a long time, forming glaciers that flowed downslope, sculpting the flanks of the edifice.

The problem is... we couldn't find ice anywhere! However, we could see some glacial features that we know can't survive for long after ice melts. This is the case for crevasses: fractures in the glacier disappear when ice melts or sublimates. We didn't see the ice on this part of Mars, but we could recognise the crevasses sculpted in the dust layer that covers the ice. For that reason, our second conclusion is that the ice causing the extensive fields of glacial *marsforms* must still be below the surface – or it melted very, very recently.

# Did you know that Mars had ice ages?

Crater counting has provided evidence of glacial activity, both ancient (more than 1000 million years ago) and recent (less than 2 million years ago). The cold periods in Mars history are related to orbital changes (mainly changes to spin axis angle) – just like Earth, where the orbital cycles control most of the Quaternary climate change, as discovered by Milutin Milankovic in 1922!

Images courtesy of NASA



View of the Hecates Tholus volcano, in the Elyisum region of Mars, and the area in which glacial marsforms have been observed. The area was chosen because its high concentration of glacial forms found during general exploration of the volcano slopes.

Partial view of the geomorphological map showing multiple glacial-related features, highlighting the potential glacier tongues. Colours are part of a conventional map legend: blue hues represens glacial areas.

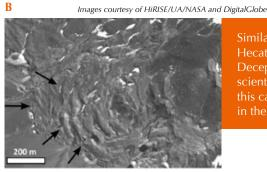
Image courtesy of Miguel A. de Pablo and Juan D. Centend






Image courtesy of HiRISE/UA/NASA and DigitalGlobe

Through crater counting (see box p.17), we also calculated the age of the different glacial deposits that we observed on the images. We found a wide range of ages – from 1000 million years to 350 000 years – which means that the Hecates Tholus volcano had a long history in which the glaciers slowly sculpted





its northwestern flank. In fact, we proposed the existence of cold periods, in which the ice tongues covered an important part of the volcano and its surroundings, and also warmer periods, in which the glaciers were smaller and covered only parts of the flank, such as in the present time. Crevasses (fractures on the ice due to its flow) on Hecates Tholus (A) and on glaciers on Deception Island, Antarctica (B), where they are covered by volcanic deposits from the last eruption in 1970.

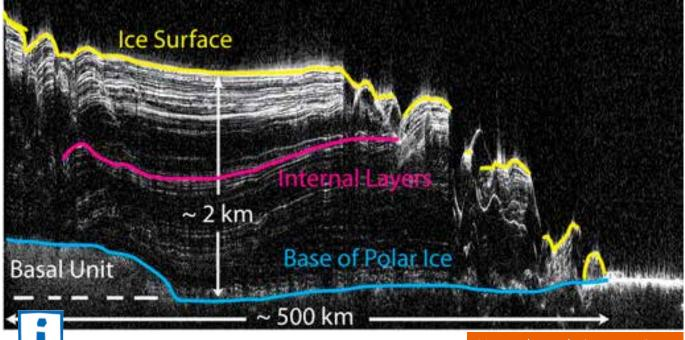
Similarities between marsforms in Hecates Tholus (A) and landforms in

scientists to deduce their origin – in this case, glacial ridges are observed

dge s

#### **Future steps**

We plan to repeat our observational study in other volcanic regions on Mars to see if the same pattern exists and to get a better idea of the global distribution of glaciers and ice on Mars. These studies will further our understanding of the climate, its evolution and its characteristics on our neighbouring planet. The presence of glacial features on volcanic edifices could also mark the location of sites Image courtesy of NASA/ESA/JPL-Caltech/University of Rome/Washington University in St. Louis



# Did you know that liquid water is not stable on Mars?

BACKGROUND

All the water that has been found on Mars exists in a gas or solid state. Mars' atmospheric pressure is very low (around 6 mbar, compared with Earth's average of 1013 mbar) and below the minimum required for liquid water stability.

where life, if it existed, could have found water and heat to survive, even in the cold and dry environment on Mars.

Upcoming studies will use a new kind of tool: penetration radar. This technique allows us to measure the properties of materials below the surface and to investigate their variations: if there is ice below the surface, it should be distinguishable in the radar data, just as we observed in the Martian polar caps. Radar data from NASA and ESA will allow us to corroborate our interpretations of observations from the Hecates Tholus glaciers and other areas on the red planet, thanks to a modern, collaborative and interplanetary effort to further science.

#### Web references

- w1 NASA's Mars Exploration Missions website provides information on all the past, present and future missions to Mars by different countries and space agencies. See: http://mars.jpl.nasa.gov/ programmissions/missions/
- w2 The Planetary Science Archive of the ESA stores data from planetary and universe exploration missions.
  It is free to use. See: www.rssd.esa. int/PSA
- w3 NASA's Planetary Data System stores all the data from the planetary and universe exploration missions. It is free to use. See: http:// pds.nasa.gov/
- w4 The All Mars images webpage from Arizona State University (USA) shows all the images from Mars acquired since the Viking missions in the late 1970s. To investigate this user-friendly resource, see: http://themis.asu.edu/maps
- w5 The Mars Orbital Data Explorer has a user-friendly search tool to extract data from any mission to

Mars northern polar ice cap section, based on ground penetration radar data showing the ice and sediments lavers.

Mars. See: http://ode.rsl.wustl. edu/mars/

- w6 The Mars Odyssey's THEMIS has generated many images that can be searched by topic (including ice-related topics). The site is useful for learning and develop of didactic activities. See: http://themis.asu. edu/topic
- w7 The website of the Mars Ice Consortium contains links to free educational resources about Mars from different institutions. See: www.mars-ice.org
- w8 JMars is a freeware and multiplatform Geographic Information System that is used by planetary scientists to visualise different types of data from Mars, such as images, topography, spectrometry and many other data. The site requires free registration and can be found at http://jmars.asu.edu/
- w9 You can search for glacier-related terminology and photos on the Glaciers online photo glossary for secondary education. See:

### **Cutting edge science**

#### Do you know how scientists estimate the age of the surfaces of Mars?

It is simple and efficient: they count the craters left by meteorites after their impacts on the surface of Mars – and any other planet or moon. High crater density corresponds to old surfaces and low crater density is linked to young surfaces.

www.swisseduc.ch/glaciers/ glossary/index-en.html

#### References

BACKG

De Pablo MA, Centeno JD (2012) Geomorphological map of the lower NW flank of the Hecates Tholus volcano, Mars (scale 1:100,000). *Journal of Maps* **8**: 208-214

#### Resources

- The Google Earth freeware allows viewers to visualise images at different resolutions and scales not only of Earth but also of Mars (and the Moon). and can be used to make comparative analysis. See: www. google.com/earth/index.html
- The Google Mars webpage contains a simple map of Mars with topography, and mosaics of visible and infrared images. See: www.google. com/mars/
- To learn more about the history and evolution of Mars, see:

Forget C, Costard F, Lognonné P (2006) *Planet Mars: story of another world*. Chichester, UK: Springer-Verlag/Praxis. ISBN: 978-0387489254

- Ever thought of visiting Mars? This book might give you all the goodtips to do so:
  - Hartmann WK (2003) *A travelers' guide to Mars*. USA:Workman Publishing Company. ISBN: 978-0761126065

To learn more about the story of water on Mars, see:

Carr MH (1996) *The water on Mars.* Oxford, UK: Oxford University Press. ISBN: 978-0195099386

To lean more about the geology of Mars, see:

Carr MH (2006) *The surface of Mars.* Cambridge, UK: Cambridge University Press. ISBN: 978-0521872010

To learn more about the evolution of the climate on Mars, and how it was once wet and warm, read:

Kargel JS (2004) *Mars: a warmer and wetter planet.* Chichester, UK: Springer-Verlag/Praxis. ISBN: 978-1852335687

Miguel Ángel de Pablo is an Assistant Professor at the University Artistic illustration showing NASA's Mars Reconnaissance Orbiter passes above a portion of the planet called Nilosyrtis Mensae

of Alcalá in Madrid, Spain. He is a geologist and has focused his interests on Mars since 1996. He has experience in geological and geomorphological cartography, volcanism and glaciers, which he has studied in Iceland and Antarctica. He is also a member of the Science Team of NASA's Mars Science Laboratory on *Curiosity*.

Juan D. Centeno is Associate Professor at the University Complutense in Madrid, Spain. He is also a geologist with more than 25 years experience teaching geomorphology and environmental geology and studying glacial, periglacial and granitic landscapes all around the world.

Miguel and Juan are now working together to study glacial landforms in the flanks of the Hecates Tholus volcano of Mars.



To learn how to

page 57.

use this code, see